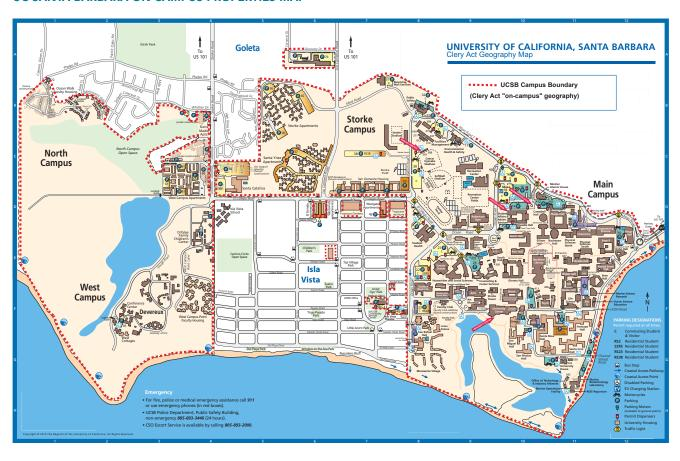
## **Appendix**

# Clery Act Geography Maps

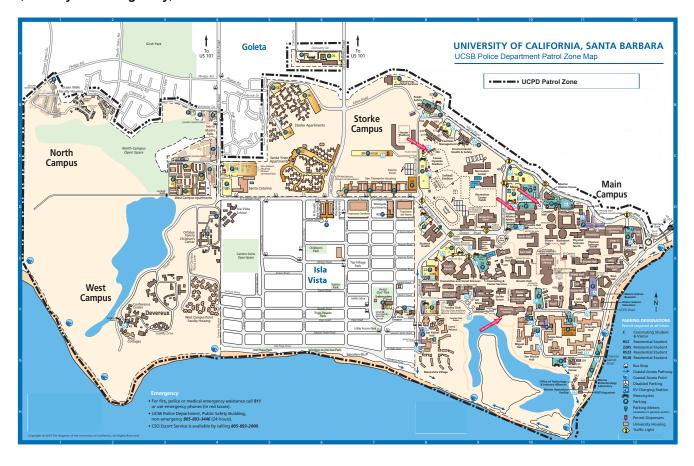
### UC SANTA BARBARA ON-CAMPUS PROPERTIES MAP



UC Santa Barbara 152

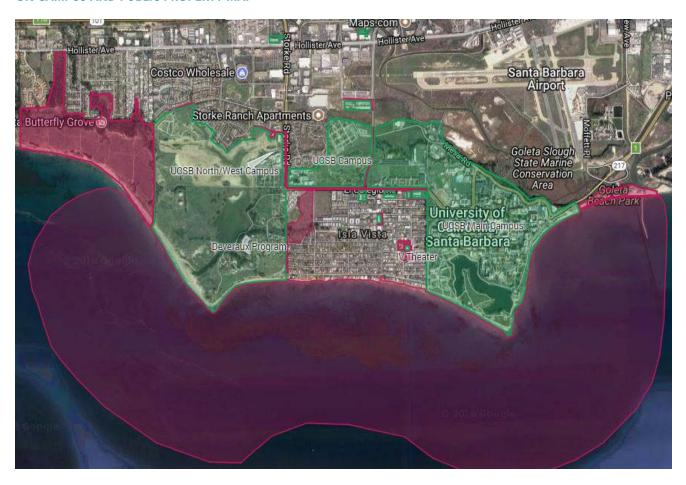
### UC SANTA BARBARA POLICE DEPARTMENT PATROL ZONE MAP

(for Daily Crime Logs only)



UC Santa Barbara 153

#### **ON-CAMPUS AND PUBLIC PROPERTY MAP**



- Green identifies UC Santa Barbara "on-campus" Clery Act geography.
- Red identifies "public property" Clery Act geography.

UC Santa Barbara 154